BHARATPUR AIRPORT



Brief Description

Bharatpur Airport is situated at Bharatpur Metropolitan Municipality of Chitwan District, Bagmati Province. The airport is a fast growing domestic airport in terms of aircrafts and passengers' movement. From the tourism point of view, this airport serves as a gateway to Chitwan National Park.

General Information

Name	BHARATPUR		
Location Indicator	VNBP		
IATA Code	BHR		
Aerodrome Reference Code	2C		
Aerodrome Reference Point	274041 N/0842546 E		
Province/District	Bagmati /Chitwan		
Distance and Direction from City	Amidst City South East		
Elevation	207 m./679 ft.		
Contact	Off: 977-56526573		
	Tower: 977-56520254		
	Fax: 977-56526935		
	AFS: VNBPYDYX		
	E-mail: bharatpur_cao@caanepal.gov.np		
Operation Hours	16th Feb to 15th Nov	0600LT-1845LT	
	16 th Nov to 15 th Feb	0630LT-1800LT	

Status	Operational
Year of Start of Operation	05 March, 1961
Serviceability	All Weather
Land	417194.008m ²
Re-fueling Facility	Not Available
Service	Control Service
Type of Traffic Permitted	Visual Flight Rules (VFR)
Type of Aircraft	ATR42, JS41, B190, D228, DHC6, L410, Y12
Schedule Operating Airlines	Buddha Air, Yeti Airlines
Schedule Connectivity	Kathmandu, Pokhara
RFF	Available

Infrastructure Condition

Airside

Runway	Type of Surface Bituminous Paved (Asphalt Concrete)	
	Runway Dimension	1200 m x 30 m
	Runway Designation	15/33
Parking Capacity	Four ATR42 Types	
Size of Apron	8360 sq.m.	
Apron Type	Asphalt Concrete	

Passenger Facilities

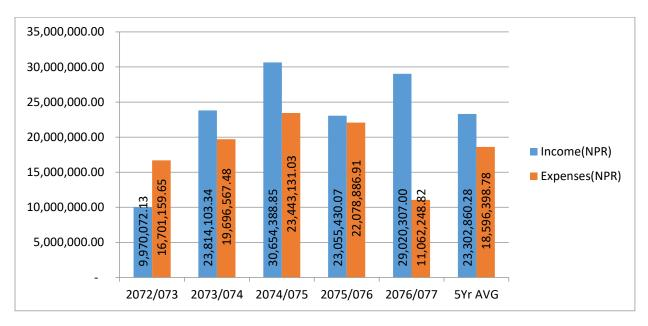
Hotels	Yes (city area)
Restaurants	Yes
Transportations	Yes
Banks/ATMs	Yes
Internet Facility	Wi-Fi
Cable TV	Yes
Baggage Trolley	Yes

Airport Facilities

Console	Two Men Position Tower Console with Associated Equipment and Accessories			
Communication, Navigation & Surveillance Systems				
	Communication	HF SSB, VHF, Hot Line		
	UHF Band Communication System	Yes		
	Navigation	NDB		
Security and Facilitations				
-	X-Ray	Yes		
	Walk Through/ Hand Held Metal			
	Detector	Yes		
	CCTV Surveillance System	Yes		
	FIDS	Yes		
Meteorological Services		Tower Observation		
Electro-Med	Electro-Mechanical Facilities			
	Power Supply	Yes (3 Phase Dedicated and Normal City Supply)		
	Runway End Light	Yes, at RWY 15		
	Runway Threshold Identification Light	Yes, at TRWY 33		
	Stand -by-supply	Solar, Inverter, Generator		
	Air Conditioner	Yes		
Rescue and	Fire Fighting Services	Yes		

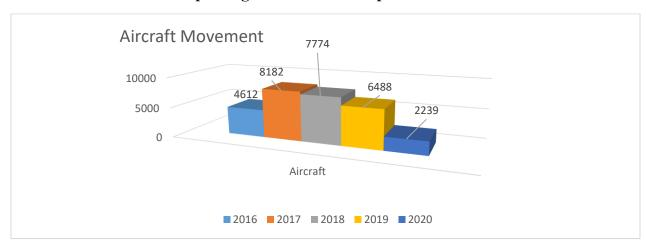
Financial Overview (Income & Expenditure)

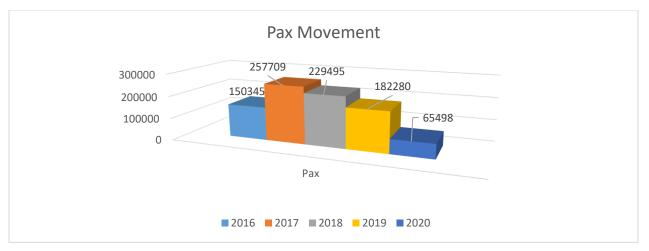
Fiscal Year	Income(NPR)	Expenses(NPR)
2072/073	9,970,072.13	16,701,159.65
2073/074	23,814,103.34	19,696,567.48
2074/075	30,654,388.85	23,443,131.03
2075/076	23,055,430.07	22,078,886.91
2076/077	29,020,307.00	11,062,248.82
5Yr AVG	23,302,860.28	18,596,398.78

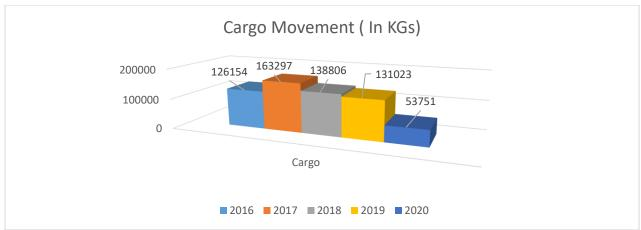


Note: Expenses do not include Staff Expenses and Expenses Directly incurred by Head Office.

Bharatpur Flight Movement Comparison 2016-2020







^{*} Data 2020 (upto November)

Profile Edited on: 30 December, 2020