GAUTAM BUDDHA INTERNATIONAL AIRPORT



Brief Description

Gautam Buddha International Airport is a hub Airport situated at Siddhartha Nagar Municipality of Rupandehi District, Lumbini Province. The birth place of Lord Buddha, Lumbini is about 18 Km west from this Airport. The Airport will serve as International Airport in near future.

Name	GAUTAM BUDDHA INTERNATIONAL
Location Indicator	VNBW
IATA Code	BWA
Aerodrome Reference Code	3C (upgrading to 4E)
Aerodrome Reference Point	273026 N/0832505 E
Province/District	Lumbini/Rupandehi
Distance and Direction from City	2.5 Km West

General Information

Elevation	105 m./344 ft.
Contact	Off: 977-71507086
	Tower: 977-71507007
	Fax: 977-71507053
	AFS: VNBWYDYX
	E-mail: gautambuddha_cao@caanepal.gov.np
Night Operation Facilities	Available

Operation Hours	16 th Feb to 15 th Nov	0600LT-1845LT		
	16 th Nov to 15 th Feb	0630LT-1800LT		
Status	In Operation			
Year of Start of Operation	08 July, 1958	08 July, 1958		
Serviceability	All Weather	All Weather		
Land	Approx. 1040301.42 m ²	Approx. 1040301.42 m ²		
Re-fueling Facility	Yes, by Nepal Oil Corporation			
Service	Control Service			
	Instrumental Flight Rule(I	FR)/Visual Flight Rule (VFR)		
Type of Traffic Permitted	Upgrading to ILS Category 1 precision Approach			
Type of Aircraft	ATR72, CRJ200/700, DHC8, MA60, ATR42, JS41, B190,			
	D228, DHC6, L410, Y12			
Schedule Operating Airlines	Buddha Air, Yeti Airlines,	Shree Airlines, Saurya Airlines,		
Schedule Operating Minnes	Nepal Airlines			
Schedule Connectivity	Pokhara, Kathmandu			
RFF Category	V	V		
	Upgrading to VIII			

Infrastructure Condition

Airside

Runway	Type of Surface	Bituminous Paved (Asphalt Concrete)
	Runway Dimension	1500 m x 30 m (upgrading to 3000m x 45 m)
	Runway Designation	10/28
Parking Capacity	Domestic: Four ATR72 Types International: Additional 5 Parking bays for C & D category Aircraft after upgrading	
Size of Apron	Domestic: 8600 sq.m.	
	International: upgrading to 51800 sq.m	
Apron Type	Asphalt Concrete / Concrete	

Passenger Facilities

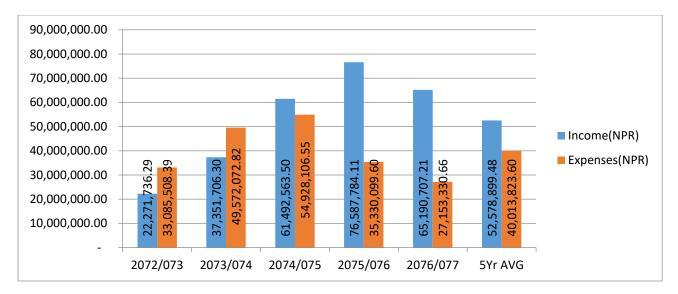
Hotels	Yes (city area)
Restaurants	Yes
Transportations	Taxi, Van, E-Rickshaw
Banks/ATMs	Yes
Internet Facility	Wi-Fi
Cable TV	Yes
Baggage Trolley	Yes

Airport Facilities

Console	Two Men Position Tower Console with Associated Equipment and Accessories		
Communication, Navigation & Surveillance Systems			
	Communication	HF SSB, VHF, AMHS, Hot Line	
	UHF Band Communication System	Yes	
	Navigation	DVOR, DME	
	Navigation	Upgrading to ILS Category 1	
Security an	d Facilitations		
	X-Ray	Yes	
	Walk Through/ Hand Held Metal Detector	Yes	
	CCTV Surveillance System	Yes	
	FIDS	Yes	
Meteorolog	gical Services	Yes	
Electro-Me	echanical Facilities		
	Power Supply	Yes (3 Phase Supply)	
	Approach Light	Yes	
	PAPI Light	Yes	
	Runway Light	Yes	
	Stand -by-supply	Solar, Inverter, Generator	
	Air Conditioner	Yes	
Rescue and	1 Fire Fighting Services	Yes	

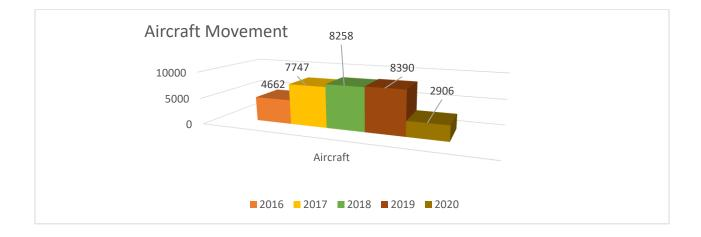
Financial Overview (Income & Expenditure)

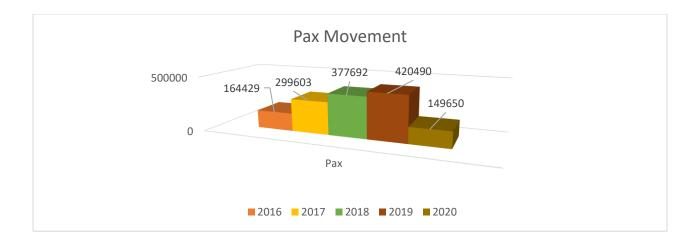
Fiscal Year	Income(NPR)	Expenses(NPR)
2072/073	22,271,736.29	33,085,508.39
2073/074	37,351,706.30	49,572,072.82
2074/075	61,492,563.50	54,928,106.55
2075/076	76,587,784.11	35,330,099.60
2076/077	65,190,707.21	27,153,330.66
5Yr AVG	52,578,899.48	40,013,823.60

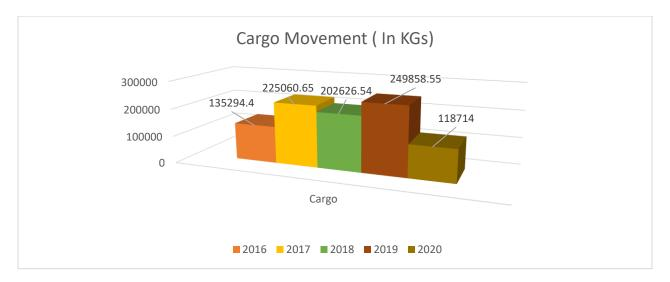


Note: Expenses do not include Staff Expenses and Expenses Directly incurred by Head Office.

Gautam Buddha Flight Movement Comparison 2016-2020







* Data 2020 (upto November)

Profile Edited on: 30 December, 2020